


Report Number: 4274 Submitted by: Power Unit 40 Company Name: M J Tanklines Date: Nov 10. 2016 Time: 02:15 Location: Latitude: 33.9286 Longitude: -118.275 WELCOME TO ACCIDENT PLAN. ARE YOU INVOLVED IN AN ACCIDENT? YES. I AM INVOLVED IN AN ACCIDENT! DON'T WORRY, WE'RE RIDING SHOTGUN. ACCIDENT PLAN WILL SEND NOTIFICATIONS AND START A REPORT. CONTINUE ONLY IN THE EVENT OF A REAL ACCIDENT. CONTINUE HAVE YOU ALREADY CALLED 911? Yes ARE YOU INJURED? No SECURE THE SCENE: ARE YOUR FLASHERS ON? Yes SECURE THE SCENE: IS YOUR ENGINE OFF? Yes SECURE THE SCENE: ARE YOUR TRIANGLES OUT? Yes REMAIN CALM. CONTINUE PREVENT FURTHER ACCIDENTS. CONTINUE DO NOT MOVE THE INJURED. CONTINUE ASSIST THOSE IN NEED TO THE BEST OF YOUR ABILITY. CONTINUE COOPERATE WITH AUTHORITIES. BUT DO NOT DISCUSS FAULT! CONTINUE WEAR YOUR SAFETY VEST. CONTINUE WATCH OUT FOR TRAFFIC AND STAY SAFE! CONTINUE TIME TO START GATHERING THE FACTS. CONTINUE WHAT IS YOUR FIRST NAME? Jimmy WHAT IS YOUR LAST NAME? P

TAKE MULTIPLE PHOTOS OF THE SCENE WHILE IT IS FRESH! USE THE CAMERA ICON BELOW.



3406-89cd-1cbd6c3a7b20.png



Download f824b378-5b6c-

de20-f772-4004b8e512c8.png




Download 97d7f53e-a0ca-


8684-e50c-b452b5e276fe.png



Download 36babe7d-1dab-

44bd-73b4-83be480df250.png






b74a-e839-b55d9de43e51.png SHOOT AS MANY OF THESE AS POSSIBLE: -WIDE SHOTS OF THE SCENE -ALL VEHICLES PATHS OF TRAVEL -SKID MARKS, DEBRIS OF DAMAGED PROPERTY



Download 136e5820-0e1e-

e155-be29-90875315ffc3.png



Download a2e776af-4593-

6c37-95ab-fd8fa25ed1ad.png HAVE YOU TAKEN AT LEAST 10 PICTURES OF THE SCENE? No

TAKE A FEW MORE FOR GOOD MEASURE.



Download 8ace1fed-c69a-

cc2d-27d6-cd8bece9c782.png





Download f1ae3ade-a35f-

4898-b434-eb27a22da76f.png



Download 951c04ef-a7b5-

0d3e-c917-b229fa944ee6.png




Download b0a092cd-961c-

8db0-ff71-bb4869870312.png



Download 58954157-5efe-

09dc-e05b-e7354705af9a.png



62f8-9b88-d4768d7ae46c.png DESCRIBE THE FIRST HARMFUL EVENT. WAS THIS A COLLISION? Yes

WAS IT A FIXED OBJECT, OR A MOVEABLE OBJECT? MOVEABLE OBJECT

WITH WHAT MOVEABLE OBJECT DID YOUR VEHICLE COLLIDE?

Moving Vehicle

INCLUDING YOUR OWN, HOW MANY VEHICLES ARE INVOLVED?

GATHER INFORMATION

0

VEHICLE #1 Page 1

- SCROLL DOWN TO SEE ALL QUESTIONS.
- GOT IT
 - SHOOT ALL SIDES OF THIS VEHICLE WHETHER DAMAGED OR NOT.



Download e9743d9d-3b90-df55-38e0-0bfa022e5260.png




Download 63e1a000-b1cc-71cd-d5b0-3dc0441f1dac.png



Download 04816e83-b54f-9e5d-80fe-2cc6a8b4b8dd.png



- WHAT TYPE OF VEHICLE IS THIS?
- Passenger Car
- WHAT COLOR IS THIS VEHICLE?
- BLACK
- WHAT DIRECTION WAS THIS VEHICLE TRAVELING AT THE TIME OF THE CRASH? WEST BOUND
- HOW WAS THIS VEHICLE MOVING AT THE TIME OF THE CRASH? Out of Control
- HOW WAS THIS VEHICLE MOVING AT THE TIME OF THE CRASH? Out of Control
- DID THIS VEHICLE HAVE A DRIVER?
- Yes
 IS THIS DRIVER INJURED?
- No
- ASK THE DRIVER FOR PERMISSION TO PHOTOGRAPH THEIR LICENSE.
- There were no images submitted • ASK THE DRIVER FOR THEIR PHONE NUMBER.
- 323
- ASK THE DRIVER FOR PROOF OF INSURANCE AND TAKE A PHOTO OF THE ID CARD.



- Download a5814523-114f-998a-4d77-8bc124dbeec2.png
 PRESS RECORD AND ASK THE DRIVER WHAT HAPPENED.
- PRESS RECORD AND ASK THE DRIVER WHAT HAPPENED.
 Download 82707f80-be0a-6389-d775-36a44b263d4e.mp4
- DID THIS VEHICLE HAVE ANY PASSENGERS?
- No
- MAKE SURE TO TAKE A PICTURE OF THE LICENSE PLATE.





Download 0c99f6cd-3a4d-f22b-38c7-8ecce6d26f83.png



- No audio or text was submitted.

WITNESSES Page 1

- ARE THERE ANY WITNESSES TO THIS ACCIDENT? No
- OFFICER
- Page 1
- ASK THE OFFICER FOR INSTRUCTIONS REGARDING HOW TO ACQUIRE THE POLICE REPORT. TAKE A рното.



ROADWAY

Page 1

- DESCRIBE THE ROADWAY CONDITIONS AT THE TIME OF THE ACCIDENT.
- Dry • DESCRIBE ANY CONTRIBUTING ROAD RELATED CIRCUMSTANCE. None
 - CHOOSE THE BEST DESCRIPTION OF THE ROADWAY.

One-Way

• RECORD ANY INFORMATION ABOUT THIS ACCIDENT SCENE THAT COULD BE HELPFUL TO AN INVESTIGATION.

No audio or text was submitted.

CRASH

Page 1

• DESCRIBE ANY CONTRIBUTING ENVIRONMENTAL CIRCUMSTANCE.

None

- HOW DID YOUR VEHICLE FIRST CONTACT THE OTHER VEHICLE?
- T-Bone
- $\circ\,$ Please record any special information about this harmful event that would help in an investigation.

No audio or text was submitted.

MY VEHICLE

Page 1

- WHAT IS THE UNIT NUMBER FOR YOUR VEHICLE? 40
- PHOTOGRAPH ALL SIDES OF YOUR VEHICLE WHETHER DAMAGED OR NOT.



Download c9b41764-018d-13f5-e618-70caea819f6b.png





Download 502c48f5-d139-9dc0-c193-d3909f3f1ce5.png



Download b047ff83-52a8-086e-db01-acee647fdd9e.png



Download ca217398-1940-5394-e582-dc64331ebfdc.png



Download 92d281d8-0250-1df0-fff2-2331535b01e8.png



Download c71d9338-4712-d64f-24b2-14ec80104e68.png



Download b449fab7-b13f-baad-95d3-bf7c785c3203.png



Download 75d31008-f2fb-e232-0599-99dd85431e74.png



- WERE YOU HAULING A TRAILER?
- Yes
- HOW BADLY DAMAGED IS YOUR VEHICLE?
- Minor Damage
- IS THERE CARGO DAMAGE?
- NO DAMAGE

HAVE YOU GATHERED ALL OF THE INFORMATION TO THE BEST OF YOUR ABILITY? Yes

HAS ANYONE DIED AS A RESULT OF THIS ACCIDENT?

No

HAVE YOU RECEIVED A CITATION FROM LAW ENFORCEMENT?

No THE LAW DOES NOT REQUIRE YOU TO TAKE A DRUG OR ALCOHOL TEST.

CONTINUE

CONSULT YOUR SUPERVISOR FOR QUESTIONS REGARDING COMPANY DRUG TESTING POLICY. CONTINUE

PERSONAL STATEMENT: PRESS RECORD AND TELL WHAT HAPPENED IN YOUR OWN WORDS. Download 2a254b35-4341-59e3-3182-7d12ef3d3c9e.mp4

IS THIS REPORT TRUE AND ACCURATE TO THE BEST OF YOUR ABILITY?

Yes

PLEASE ENTER YOUR FULL NAME.





Download 71aee43a-41be-ec8c-9630-

f3db7581ba9d.png

Weather Conditions

image:

-url: http://icons.wxug.com/graphics/wu2/logo_130x80.png -title: Weather Underground -link: http://www.wunderground.com

display_location: -full: Los Angeles, CA -city: Los Angeles -state: CA -state_name: California -country_ies3166: US -zip: 90061 -magic: 1 -wmo: 99999 -latitude: 33.91999817 -longitude: -118.26999664 -elevation: 39.0

observation_location: -full: Berendo Avenue, Gardena, California -city: Berendo Avenue, Gardena -state: California -country: US -country: ISO -country: Jso3166: US -latitude: 33.893120 -longitude: -118.293587 -elevation: 68 ft

estimated:

station_ld: KCAGARDE28 observation_ltime: Last Updated on November 10, 1:15 AM PST observation_ltime_rfc822: Thu, 10 Nov 2016 01:15:58-0800 observation_epoch: 1478769358 local_time_rfc822: Thu, 10 Nov 2016 01:22:06-0800 local_epoch: 1478769726 local_tz_offset: 0800 weather: Clear temperature_string: 74.5 F (23.6 C) temp_f: 74.5 temp_c: 23.6

relative_humidity: 34% wind_string: Calm wind_dir: North wind_degrees: 0 wind_mph: 0 wind_gust_mph: 1.2 wind_kph: 0 wind_gust_kph: 1.9 pressure_mb: 1015 pressure_in: 29.98 pressure_trend: dewpoint_string: 45 F (7 C) dewpoint_f: 45 dewpoint_c: 7 heat_index_string: NA heat_index_f: NA heat_index_c: NA windchill_string: NA windchill f: NA windchill_c: NA feelslike_string: 74.5 F (23.6 C) feelslike_f: 74.5 feelslike c: 23.6 visibility_mi: 10.0 visibility_km: 16.1 solarradiation: --UV: 0 precip_1hr_string: -999.00 in (0 mm) precip_1hr_in: -999.00 precip_1hr_metric: 0 precip_today_string: -999.00 in (-25375 mm) precip_today_in: -999.00 precip_today_metric: -icon: clear icon_url: http://icons.wxug.com/i/c/k/nt_clear.gif forecast_url: http://www.wunderground.com/US/CA/Los_Angeles.html history_url: http://www.wunderground.com/weatherstation/WXDailyHistory.asp?ID=KCAGARDE28 ob url: http://www.wunderground.com/cgi-bin/findweather/getForecast?query=33.893120,-118.293587 nowcast: